

Commission



North Sea Mediterranean

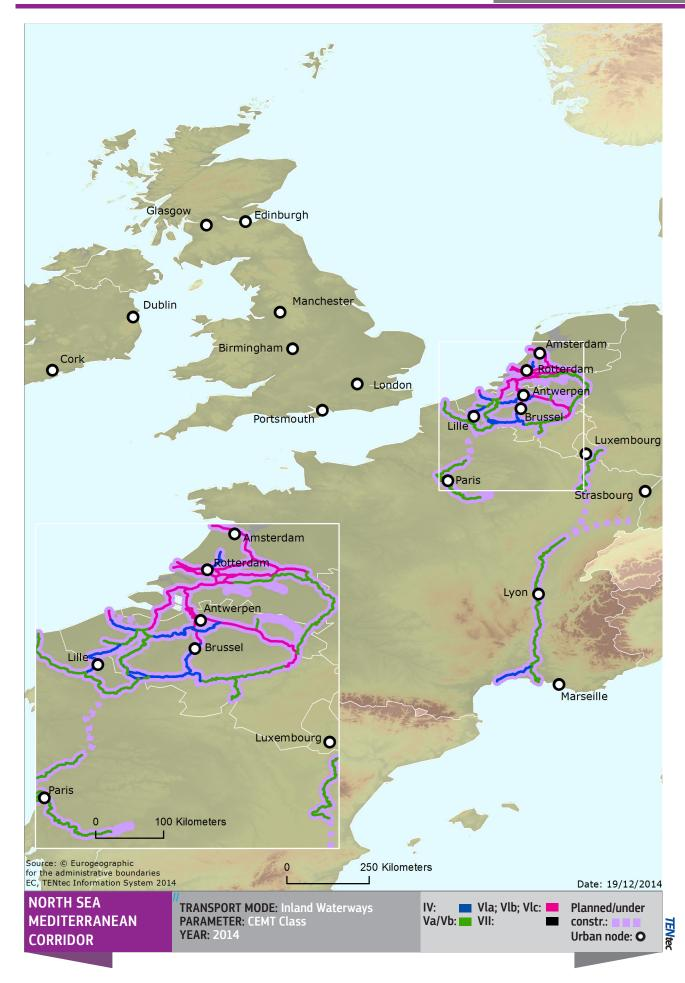
Compliance Maps TENtec Reporting

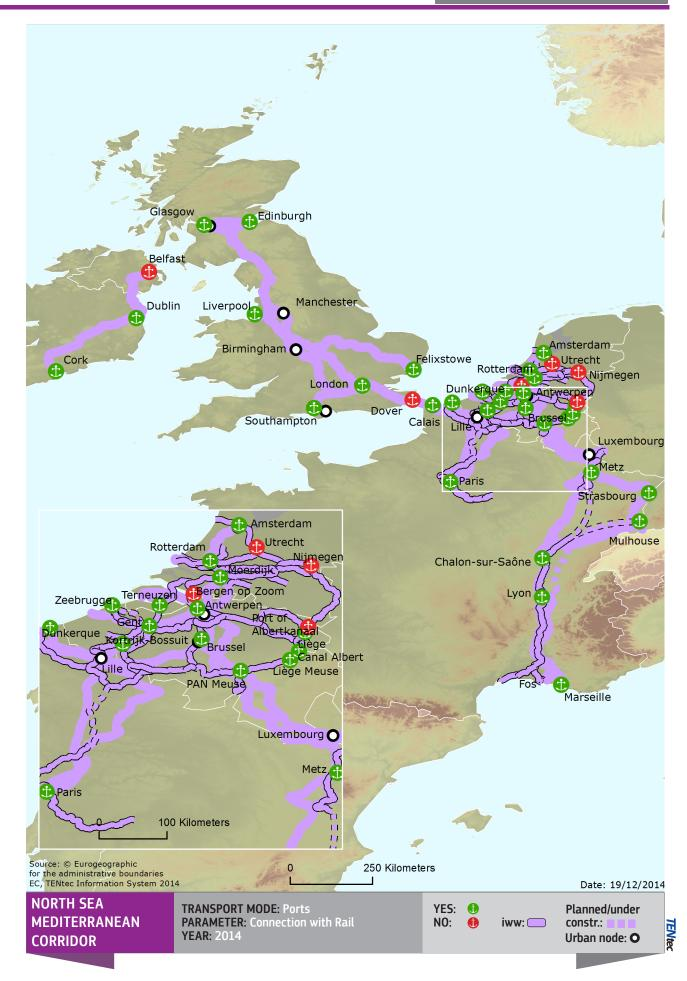
Transport

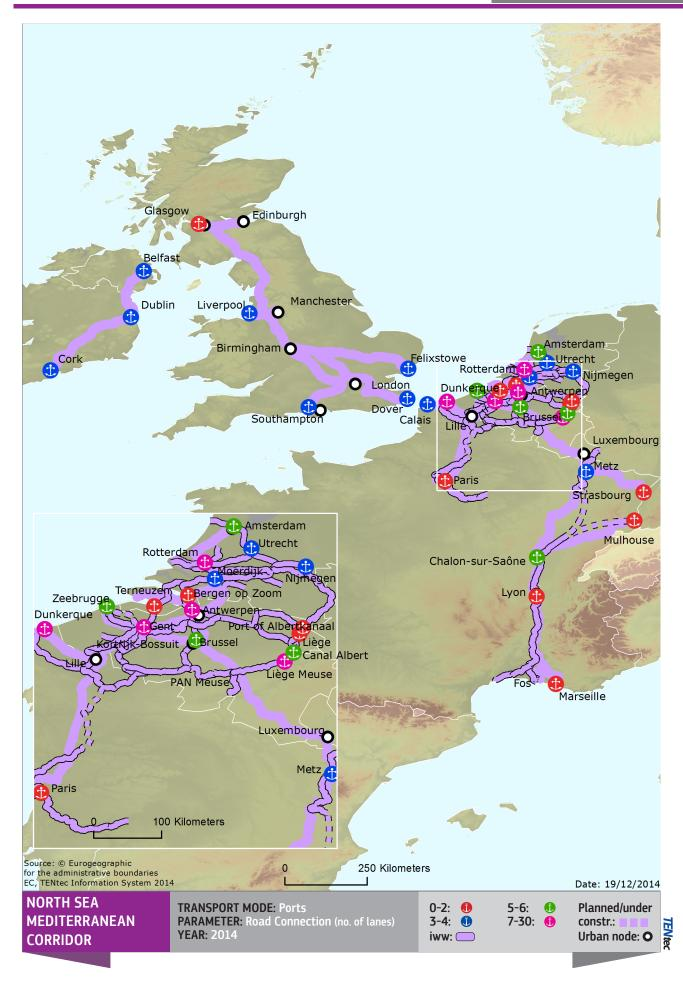
DECEMBER 2014

The individual visualised corridor maps show the current state of data encoding in the TENtec system by the contractors of each corridor study. The European Commission does not guarantee the accuracy of the data included in these maps.



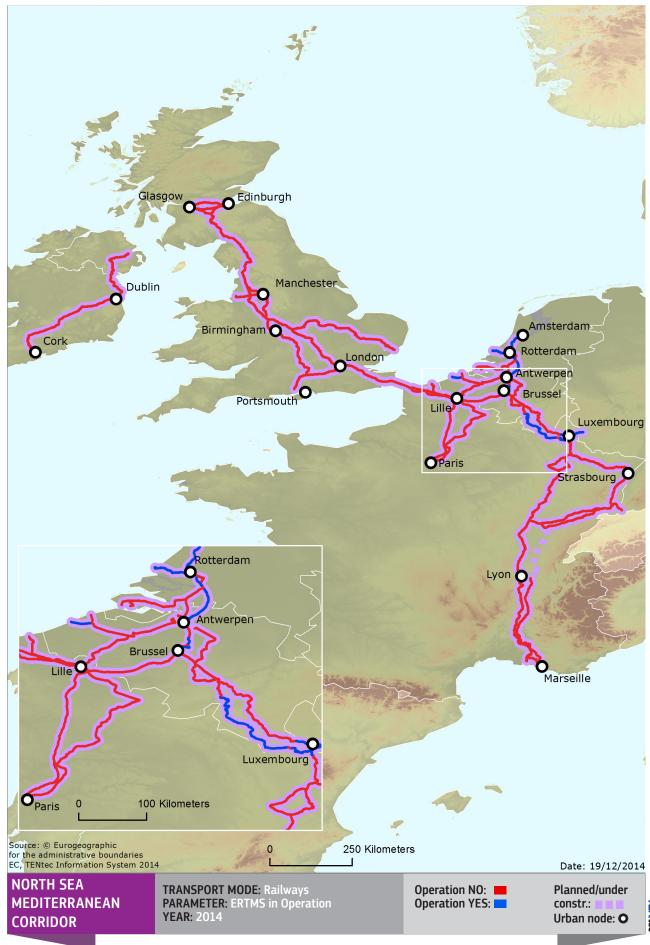




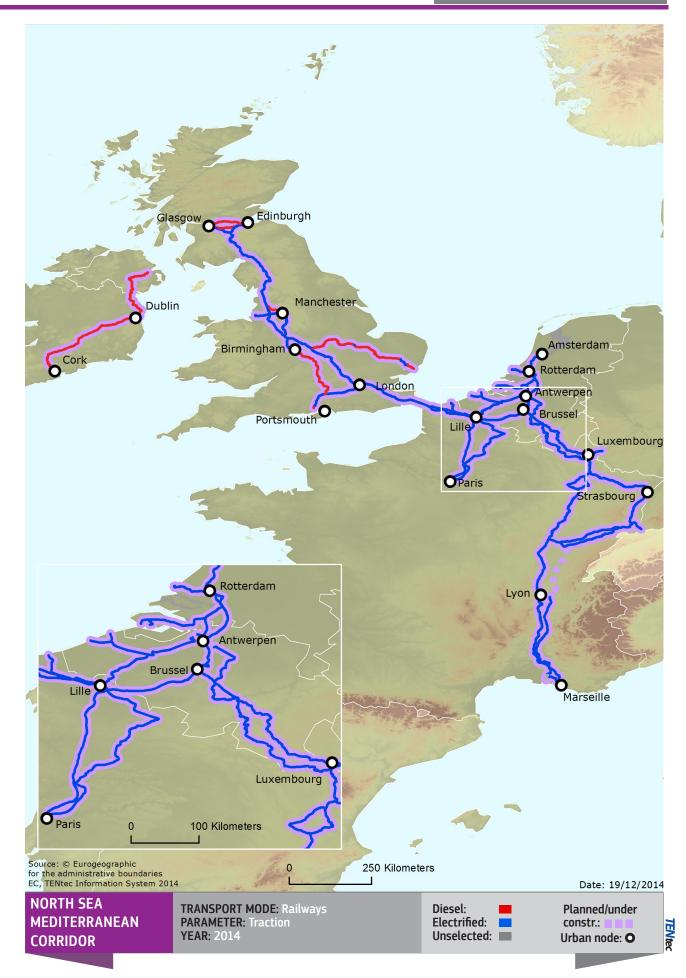


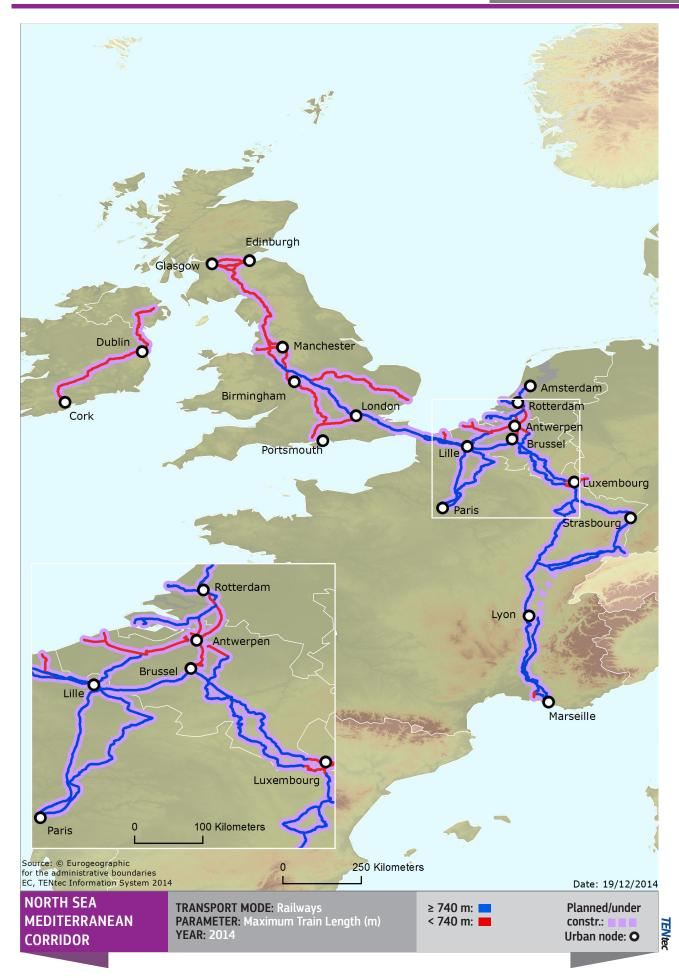


The TEN-T Core Network Corridors



TENtec





Contact details:

European Commission – Directorate General for Mobility and Transport Directorate B – European Mobility Network Unit B1 – Trans European Network http://ec.europa.eu/transport/index_en.htm email: move-info@ec.europa.eu

Offices: Rue Demot 28 1049 Brussels Belgium ublication date: December 2014 Design & Layout by TENte

DECEMBER 2014