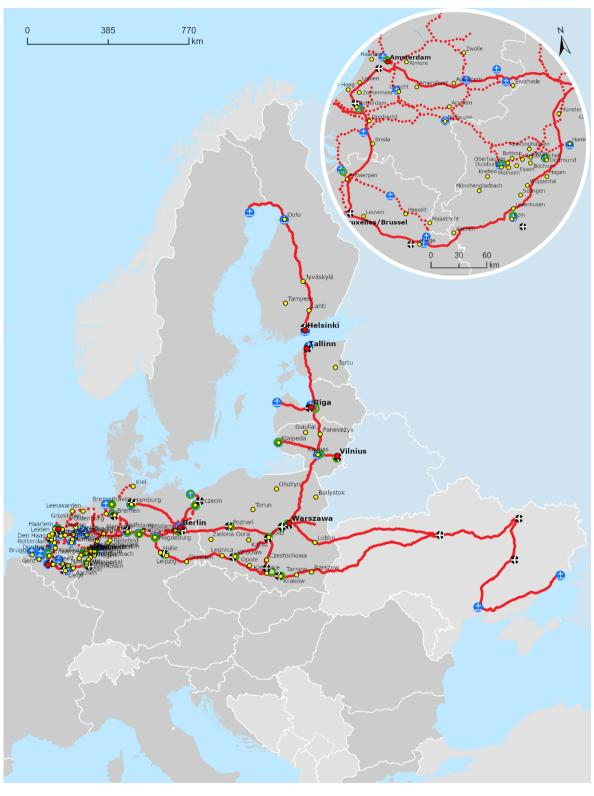
North Sea - Baltic Corridor Inland waterways and Roads, ports, rail-road terminals and airports BE BG CZ DK DE EE IE EL ES FR HR IT CY LV LT LU HU MT NL AT PL PT RO SI SK FI SE UA



Inland Waterways	Roads	Ports	Airports	Rail-Road Terminals (RRT)	Urban Nodes
• • •	-	Ĵ	•	0	0
					TENtec

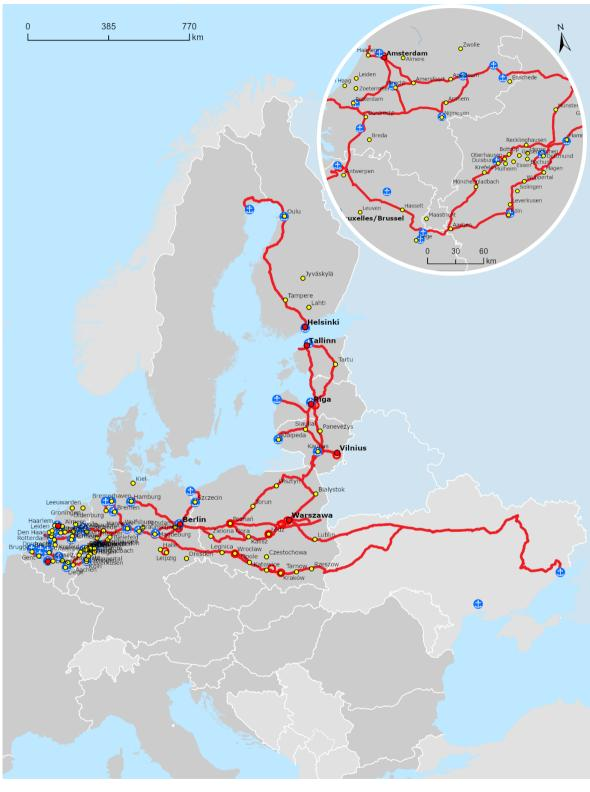
The parts of the map pertaining to corridor alignment in third countries are indicative.



North Sea - Baltic Corridor

Rail freight, ports and rail-road terminals (RRT)

BE BG CZ DK DE EE IE EL ES FR HR IT CY LV LT LU HU MT NL AT PL PT RO SI SK FI SE UA



Railways
Rail-Road Terminals (RRT)
Ports
Urban Nodes

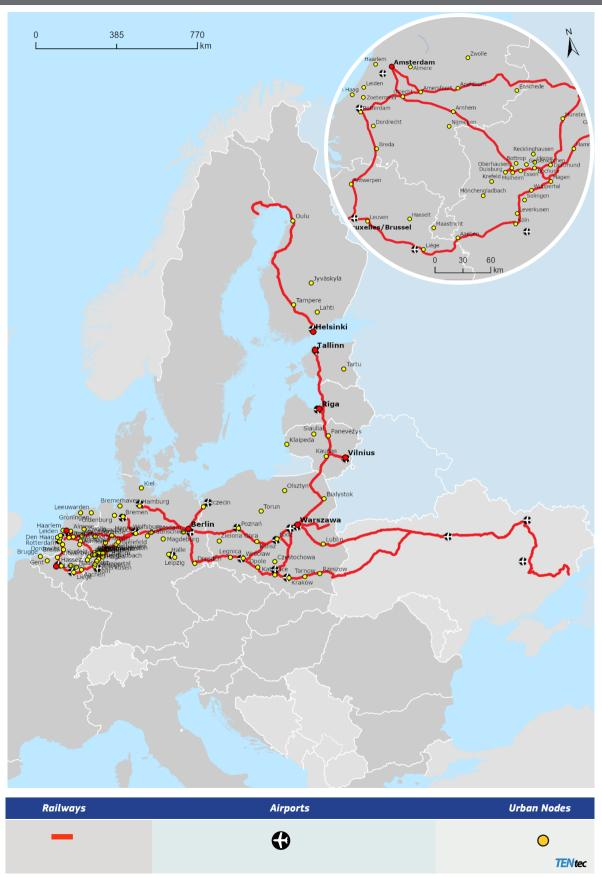
Image: Constraint of the second sec

The parts of the map pertaining to corridor alignment in third countries are indicative.



North Sea - Baltic Corridor Rail passengers and airports

BE BG CZ DK DE EE IE EL ES FR HR IT CY LV LT LU HU MT NL AT PL PT RO SI SK FI SE UA



The parts of the map pertaining to corridor alignment in third countries are indicative.